External Scan

Allan Hancock College Planning Retreat
February 2017



OUTLINE

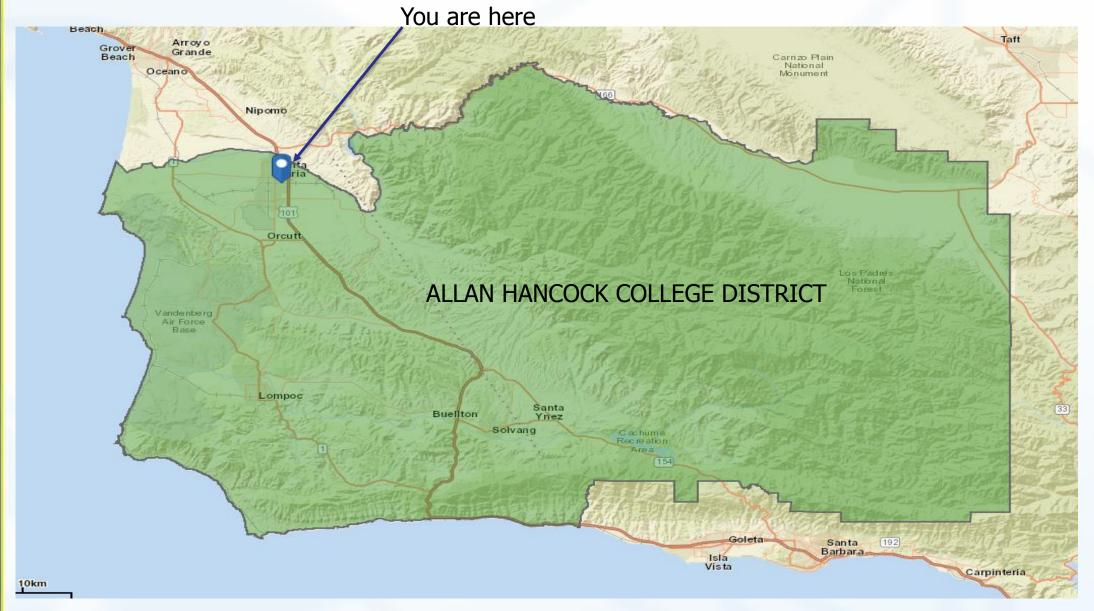
County Level Data

- County Population Projections
- County Population Projections: College-Going Age Group
- County 12th Grade Enrollment and Projections

Service Area Cities and Towns

- Projected Population Growth
- Projected Population Growth: Ages 18 to 24
- Median Age
- Median Household Income and Poverty Levels
- Population by School Enrollment and Highest Educational Attainment
- Disability Status and Veterans Status by Households







County Population Projections

Overall Population									
	Santa Barbara County		San Luis Obispo County		California				
	Population	% Change 10-Year	Population	% Change 10-Year	Population	% Change 10-Year			
2010	424,688		269,446		37,341,978				
2020	455,858	7%	283,667	5%	40,619,346	9%			
2030	487,156	7%	299,378	6%	44,085,600	9%			
2040	514,466	6%	309,689	3%	47,233,240	7%			
2050	531,583	3%	313,544	1%	49,779,362	5%			
2060	545,115	3%	318,668	2%	51,663,771	4%			
% Overall Growth 28.4%			18.3%		38.4%				
Source: Califo	ornia Department of Find	ance							



County Population Projections:

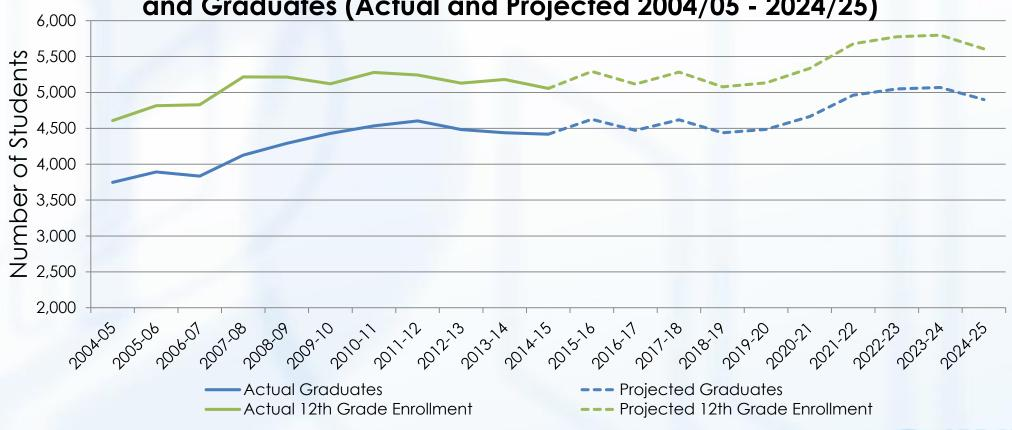
College-Going Age Group

Adult Population (18-24 Years of Age)									
	Santa Barbara County		San Luis Obispo County		California				
	Population	% Change 10-Years	Population	% Change 10-Years	Population	% Change 10-Years			
2010	271,914		177,307		23,787,173				
2020	281,631	4%	173,206	-2%	25,125,931	6%			
2030	287,261	2%	169,198	-2%	25,835,929	3%			
2040	304,677	6%	176,465	4%	27,130,966	5%			
2050	311,341	2%	177,990	1%	28,220,558	4%			
2060	309,055	-1%	177,853	0%	28,667,165	2%			
% Change Overall 14%			0%		21%				
Source: C	alifornia Department o	f Finance							



County 12th Grade Enrollment

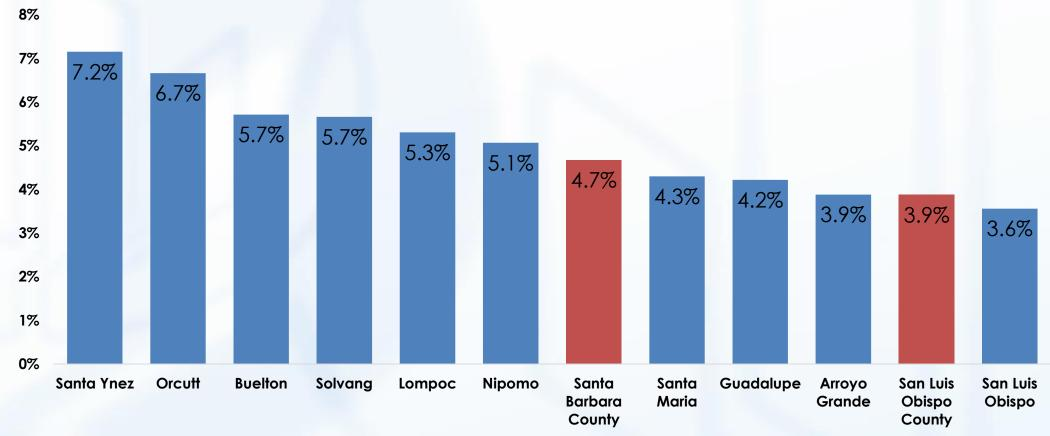
Santa Barbara County Public High School 12th Grade Enrollment and Graduates (Actual and Projected 2004/05 - 2024/25)



Source: California Department of Education



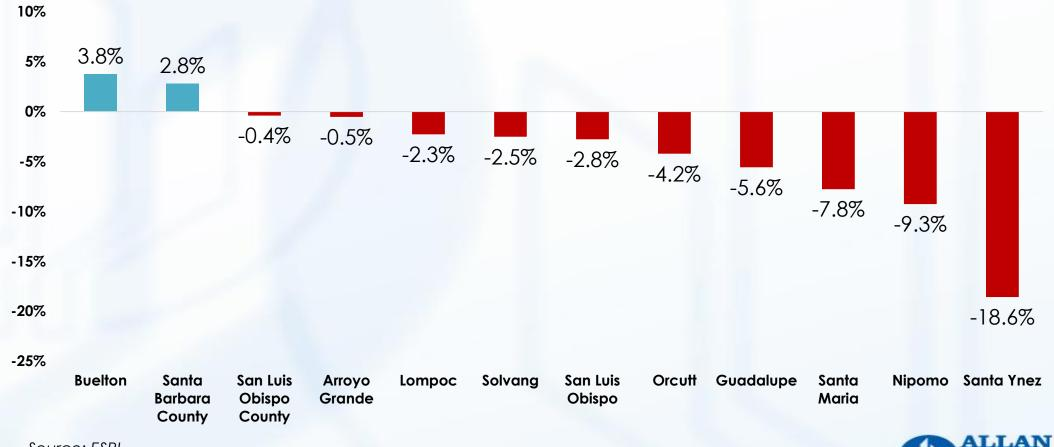
Projected Population Growth All Ages (2016-2021)



Source: ESRI



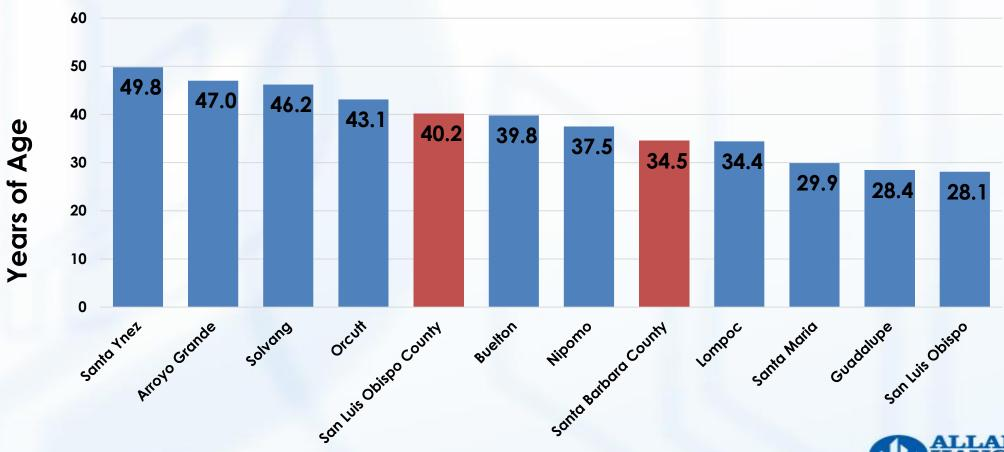




Start here. Go anywhere.

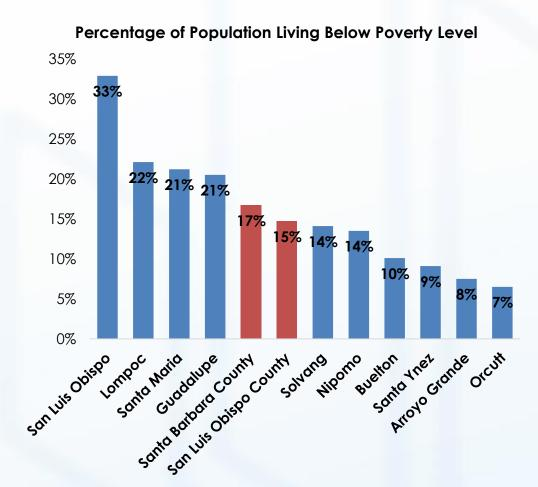
Source: ESRI

Service Area Median Age (2016)

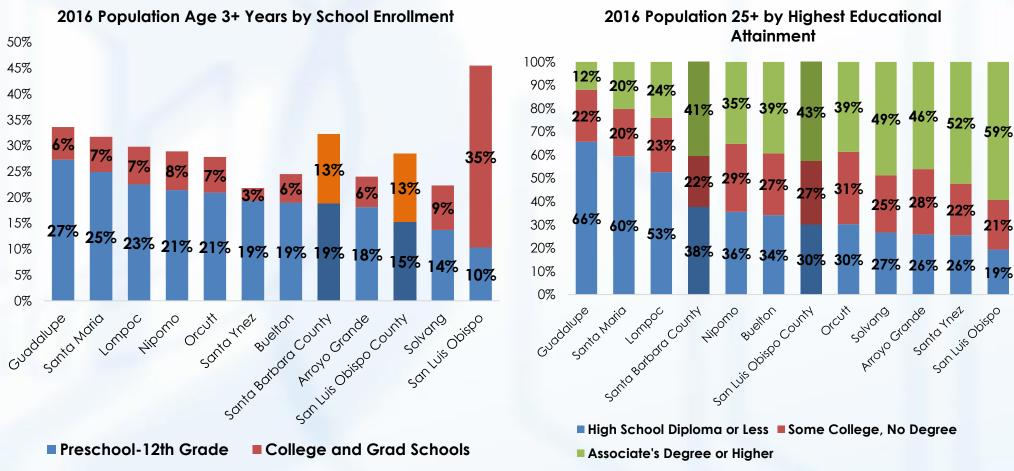






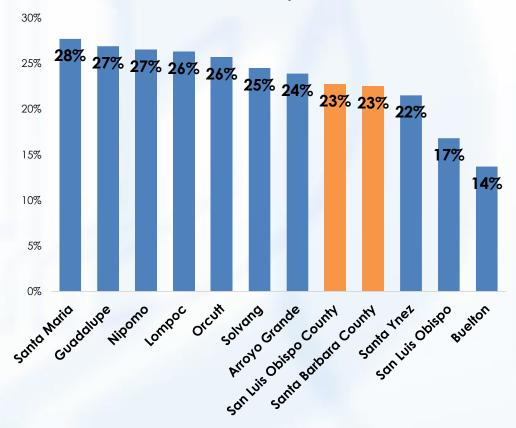












Percentage of Civilian Population Age 18+ who are Veterans

